



FORTAG California Avenue Segment → Overview & Updates



Project Partners









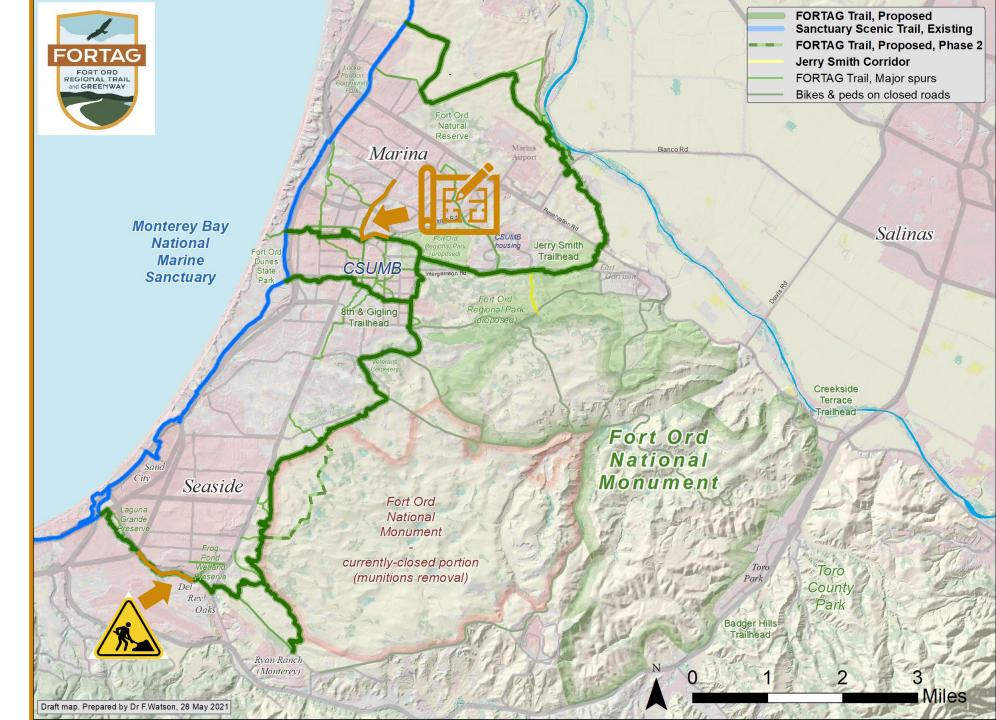


Pathway for Today's Meeting



FORTAG: Overall program overview

FORTAG: The bigger picture



FORTAG: Segments currently in design



Where we've been and where we're going

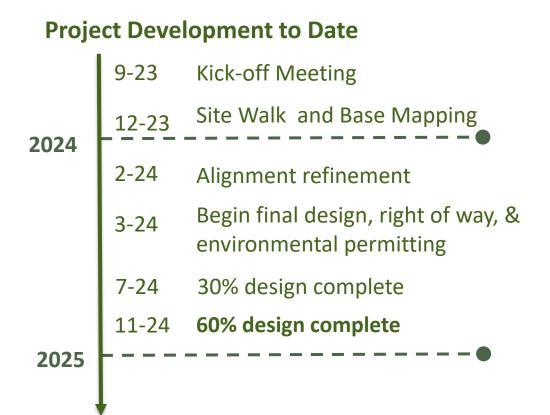
Where we've been:

DEVELOPMENT OF THE FORT ORD REGIONAL TRAIL AND GREENWAY 2013-PRESENT



200+ MEETINGS WITH ORGANIZATIONAL REPRESENTATIVES

Project Timeline



Project Development Moving Forward

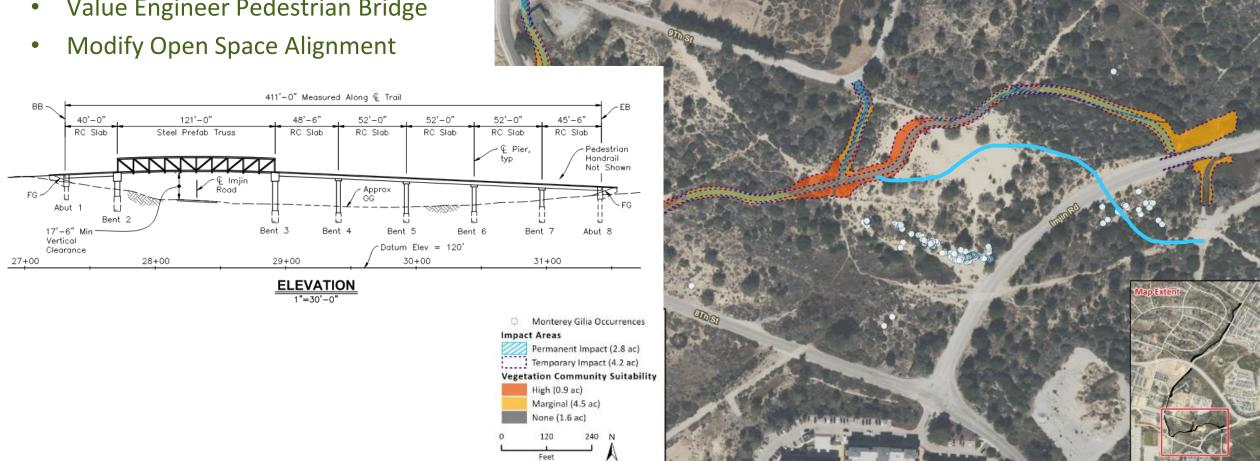


FORTAG Segment 2 - California Avenue



Refinement of 30% Design

- Address Monterey Gilia
- **Factor Soil Conditions**
- Value Engineer Pedestrian Bridge



A look at the California Avenue Segment

Safe Crossings



Rapid Flashing Beacon

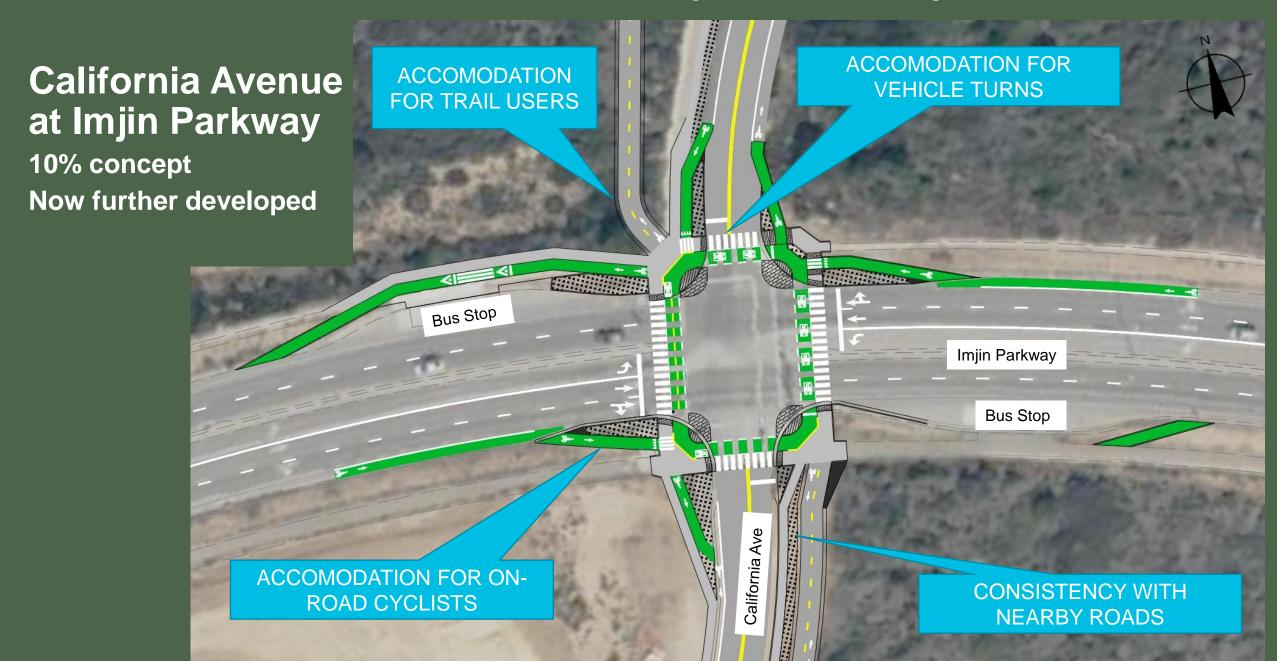
California Avenue at 8th Street

Connect to CSUMB and path along 8th

California Avenue & Patton Parkway Connect to Class II



Protected Intersection – Developer-Led Project

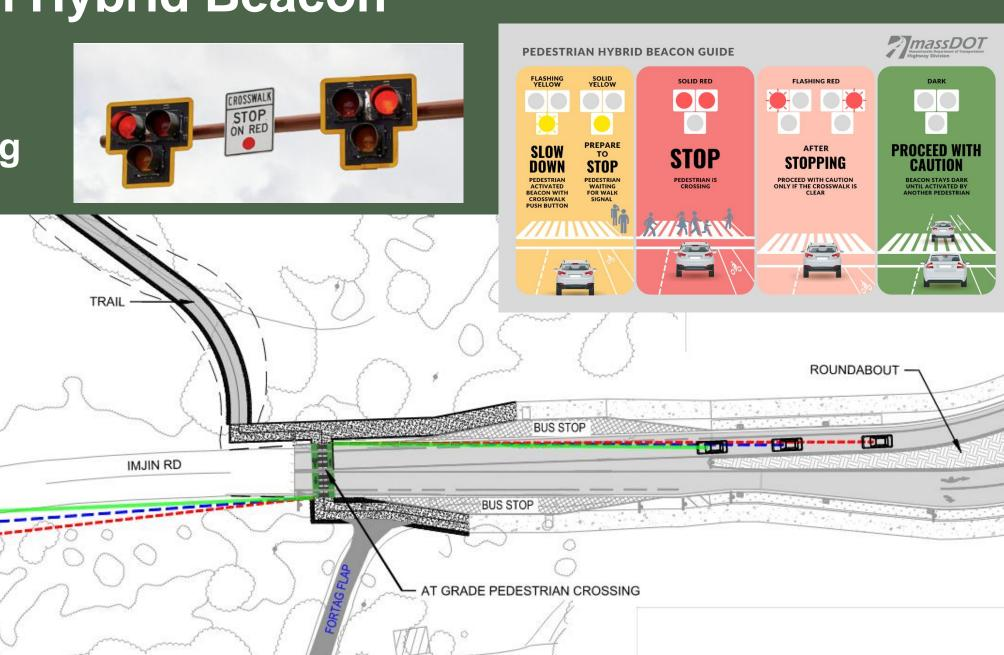


Protected Intersection



Pedestrian Hybrid Beacon

Imjin Road Trail Crossing



Pedestrian Hybrid Beacon

Existing
Crossing at
Marina Heights
Drive
Trail will connect!



Community enhancements

Using a "Theme" to create a sense of place

What is an "amenity theme"?

 A suite of street furniture and surface finishes (think bench, trash can, fence/screening, paving materials/colors, textures and artwork) placed along the trail.

How will the theme be applied?

• Using a combination of need, engineering judgment, context, and budget, various amenities will be placed along the trail.

How was the FORTAG theme chosen?

Public outreach and voting during design of the Canyon Del Rey segment

What is the FORTAG theme?

A blend of Rustic and Coastal elements

Let's look!

Rustic

SITE FURNISHING EXAMPLE IMAGES



RAILING / FENCE EXAMPLE IMAGES

PAVING / SURFACES EXAMPLE IMAGES





























Coastal

SITE FURNISHING EXAMPLE IMAGES

WALL MATERIALS EXAMPLE IMAGES

RAILING / FENCE EXAMPLE IMAGES

PAVING / SURFACES EXAMPLE IMAGES











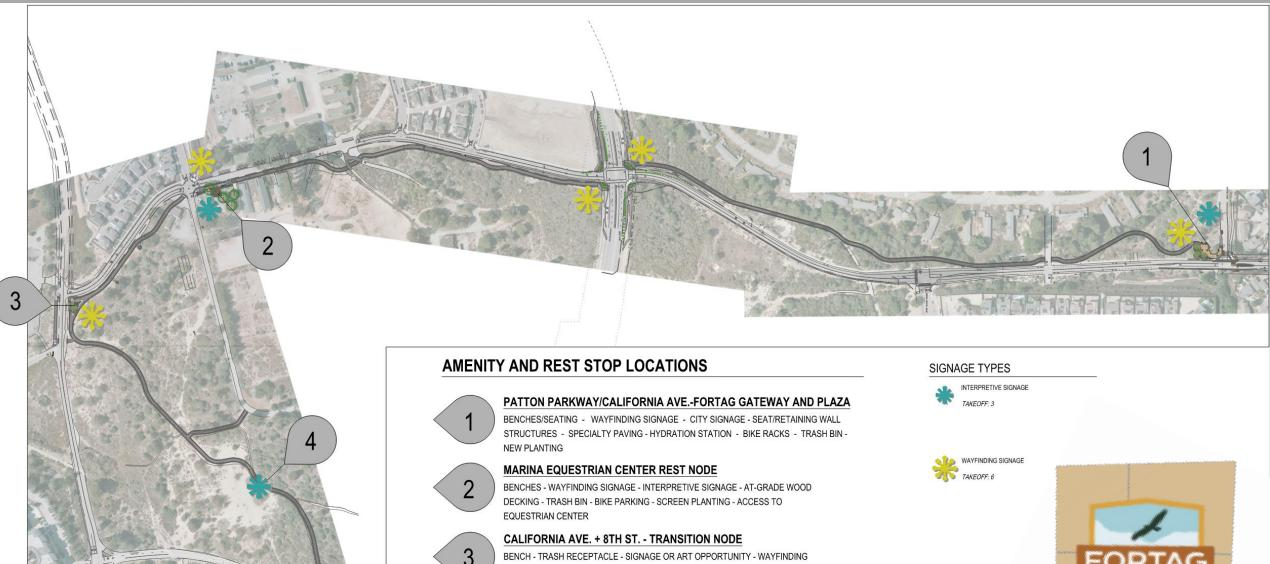












BENCHES - INTERPRETIVE SIGN - WAYFINDING SIGN - DECOMPOSED GRANITE PAVING

SIGNAGE - PLANTING

IMJIN RD. CROSSING
FORTAG PAVING MARKER/LOGO

- TRASH BIN

HABITAT OVERLOOK NODE



California Avenue & Patton Parkway



California Avenue & 9th Street



California Avenue & 8th Street



Open Space Between 8th Street & Imjin Road



Pathway forward

What to expect next?

Be on the lookout for project update mailers and e-blasts!

FORTAG General Website

https://fortag.org/

Cal Ave Project Website

https://www.tamcmonterey.org/fort-ord-regional-trail-greenway-california-avenue

Email Your Comments

fortagcaliforniaave@publicinput.com







TRAIL FEATURES

IT'S MORE THAN A TRAIL! IN ADDITION TO THE SAFETY FEATURES, HERE ARE SOME NEW AMENITIES THAT ARE INCLUDED WITH THIS PROJECT:

- MORE THAN JUST A SAFE ROUTE TO SCHOOL PROJECT! Bike racks, lighted pathways, educational opportunities, and trash bins at keu locations.
- A NEW WAY TO INTERACT IN DRO. A safe, accessible pathway that connects seven local parks and recreational amenities such as the Frog Pond, Work Memorial Park, the Butterfly Garden, and tennis courts.
- THE TENNIS COURTS ARE GETTING A FACELIFT. The trail realignment will reorient the tennis courts that will be restriped to add pickleball courts. This facelift preserves existing trees and saves \$26,000 in construction costs.
- THE BUTTERFLY GARDEN BECOMES A REALITY. The Butterfly Garden demonstration project was a success. This project builds a long-term site with permanent raised planters, a stabilized surface, an accessible planter, educational components, seating areas, a hydration station, bike racks, and more!
- A CHANCE TO STOP AND ENJOY THE VIEWS. Along the trail there
 will be multiple areas provided where you can stop, take a seat,
 and enjoy the natural environment around you.





To learn more about FORTAG visit:



www.fortag-canyondelrey.com



www.tamcmonterey.org/fortord-regional-trail-greenway

Kendall Flint, Outreach Task Manager Kendall.Flint@dksassociates.com



We are excited to invest in the community and see this through to the trail opening!





Thank you!!

→ Project Website:
https://www.tamcmonterey.
org/fort-ord-regional-trailgreenway-californiaavenue



Questions & Answers



